

Variability in Maize from Eighteenth-Century Catawba Towns

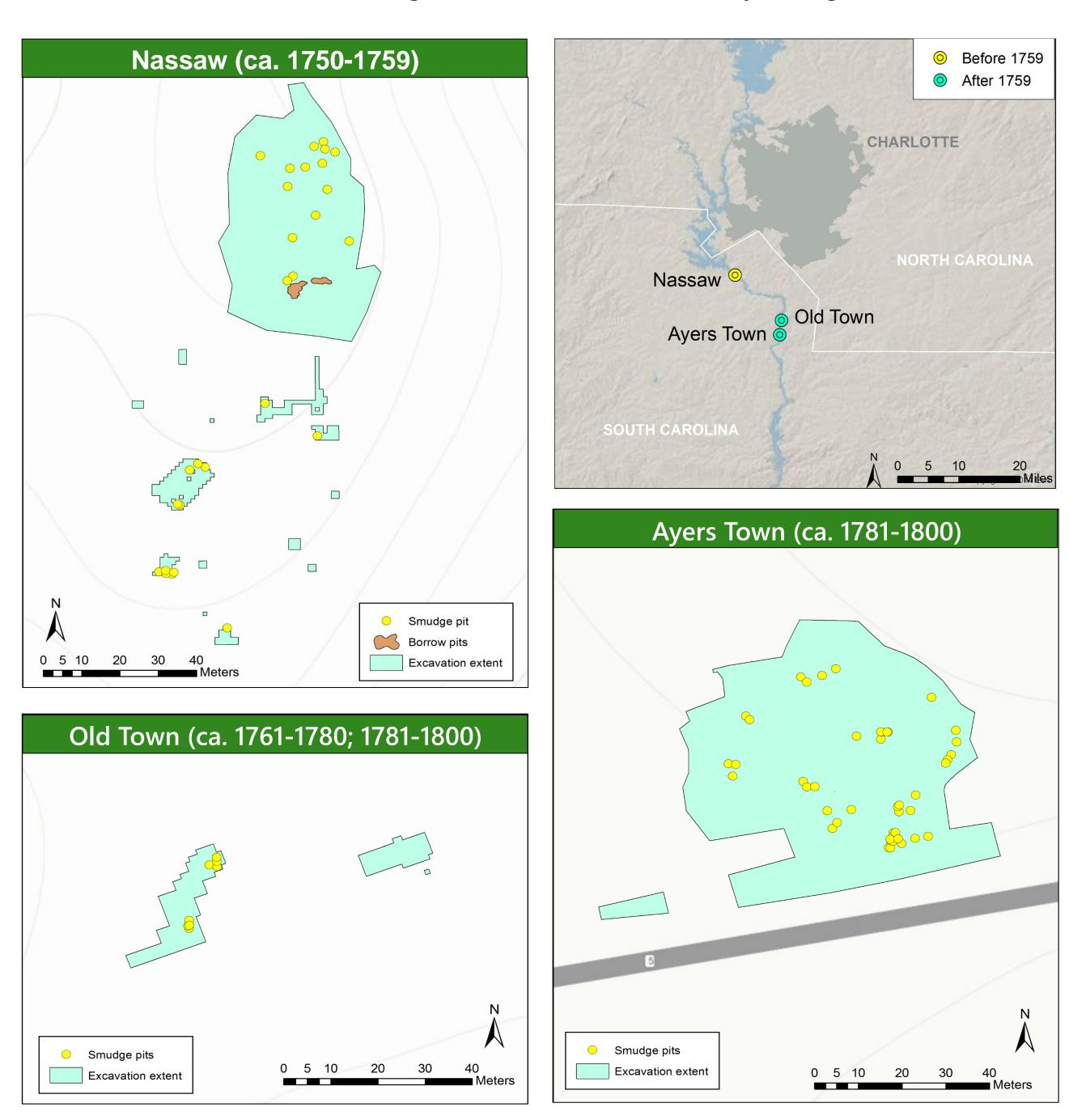
Mary Elizabeth Fitts




Introduction

By the end of the colonial period, members of the Catawba Indian Nation had succeeded in negotiating a variety of challenges that threatened their political autonomy. Having served as auxiliaries for the British colonies since 1708, they had arranged their towns in close proximity to each other for the purpose of efficient coordination and mobilization. This strategy made them a target for enemy raids and also vulnerable to being surrounded by expanding colonial settlements. These circumstances put a strain on Catawba hunting and foraging practices, a situation compounded by a regional drought from 1755 to 1759. In the years that followed, the Catawba made the difficult decision to evacuate their towns in response to a high-mortality smallpox epidemic (1759) and Cornwallis's March during the Revolutionary War (1780). After each of these incidents, members of the Nation returned to re-build their communities.

During the difficult years of the 1750s, it appears that Catawba women maintained their maize farming activities instead of turning to mast or spring-ripening grains for additional carbohydrates (Fitts forthcoming, 2017). This study examines whether their focus on maize production was accompanied by the maintenance of multiple cultivars. It also assesses change in Catawba maize variability through time.




Above, maps showing the location of smudge pits excavated by the RLA as part of the Catawba Project (Davis and Riggs 2004, Fitts et al. 2007, Davis et al. 2015). Smudge pits are most frequently associated with exterior work spaces near houses; the circular pattern observed at Ayers Town can be attributed in large part to the distribution of buildings. The Old Town smudge pits likely date to the occupation that post-dates Cornwallis's March (ca. 1781-1800).





Above, examples of excavated smudge pits. Left, Feature 50 from Nassaw. Right, Feature 49 from Old Town. While wood was sometimes used, most smudge pits were filled primarily with maize cobs. This study included cobs from 13 smudge pits.

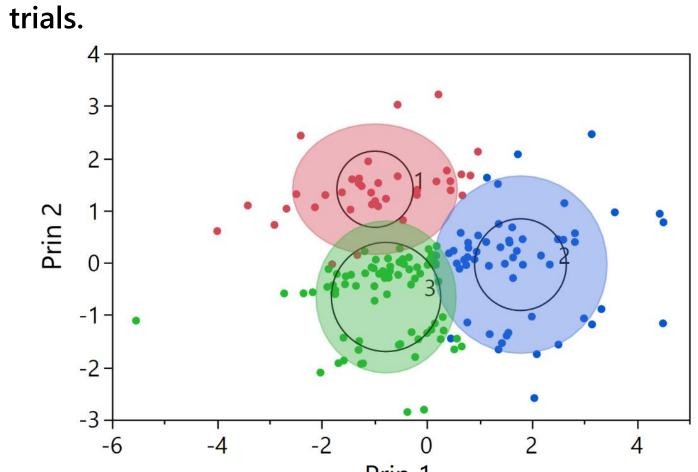


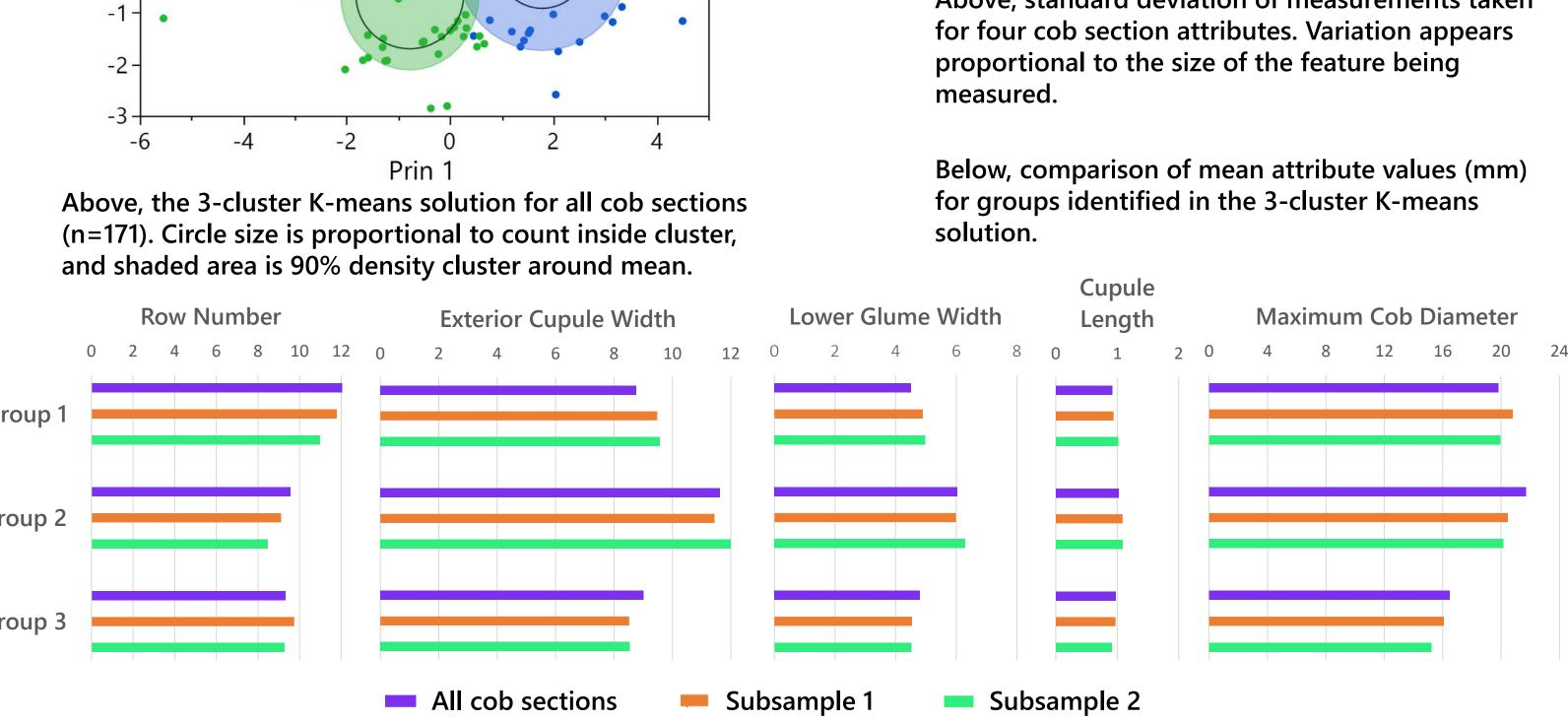
Methods

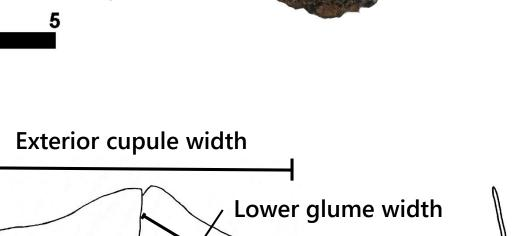
Previous quantitative studies of maize variability (King 1994, Scarry 1994) have identified row number, exterior cupule width, lower glume width, cupule length, and maximum cob diameter as attributes useful for discriminating among maize cultivars. Measurements were taken for 171 cob sections from 13 smudge pits using calipers with digital input. Each measurement was taken three times, and the average of these three scores was used for analysis. Cob portion, strength of row pairing, and cupules/cm (rounded to the nearest cupule) were also recorded for each cob section.

Analysis

Exploratory data analysis indicates that cupule width, lower glume width, and cob diameter are positively correlated. In order to determine whether cultivars could be identified as clusters, K-means analyses were run using JMP. Solutions were obtained for 0 through 17 clusters. While the data are generally continuous, the 3-cluster solution provided archaeologicallyinterpretable groups. In order to test the robusticity of the 3-cluster solution, two randomly-generated subsets of the data (n=85) were also subjected to Kmeans analysis. Comparable groups and mean attribute measurements were obtained from these two



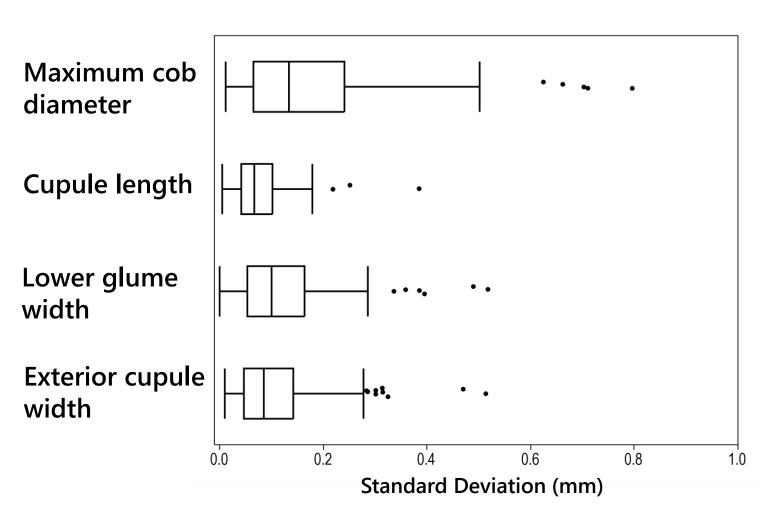




Cupule

Above, maize cupule in elevation (left) and section (right), showing location of measurements. Below, table of measurements and attributes taken and range of values obtained.

Values
Tip, Midsection, Butt
6, 8, 10, 12, 14
Strong, Moderate, Weak
2, 3, 4, 5
4.8 – 14.6 mm
2.8 – 8.2 mm
0.5 – 1.4 mm
8.5 – 28.6 mm



Above, standard deviation of measurements taken

Conclusions

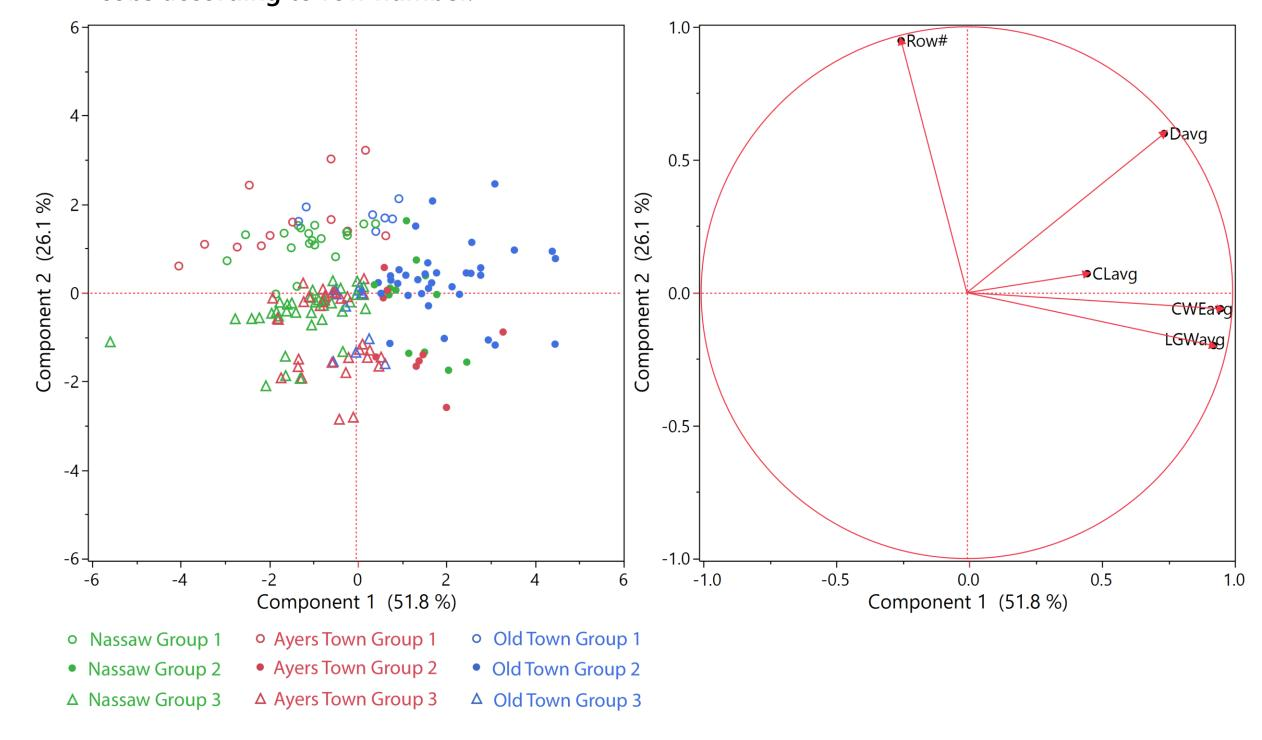
Three groups can be identified in the Nassaw, Ayers Town, and Old Town maize assemblages:

- Cobs with high row numbers (12 and 14). This group accounts for 23-28% of the Nassaw and Ayers Town assemblages, but only 14% of the Old Town assemblage.
- Cobs with row numbers ≤10 that have exterior cupule widths above 10 mm, lower glume widths greater than 6 mm, and diameters above 20 mm. This group accounts for 17-18% of the Nassaw and Ayers Town assemblages, and 67% of the Old Town assemblage.
- Cobs with row numbers ≤10 that have exterior cupule widths below 10 mm, glume widths smaller than 6 mm, and diameters below 20 mm. This group accounts for 54-60% of the Nassaw and Ayers Town assemblages, and 20% of the Old Town assemblage.

The distribution of cobs attributed to each of the three groups shows an overall similarity between Nassaw and Ayers Town. The presence of more Group 2 cobs in the Old Town assemblage (67%) suggests the acquisition of a new cultivar, or possibly a bottleneck event.

			Percent	
	N	Group 1	Group 2	Group 3
Nassaw	67	28	18	54
Ayers Town	53	23	17	60
Old Town	51	14	67	20

Above, table showing frequency of cob sections attributed to each group. Below, principal components analysis five cob section attributes. The horizontal dimension organizes cobs by exterior cupule width, lower glume width, and diameter. The vertical axis distinguishes the cobs according to row number.



It appears that during the late colonial period, Catawba women may have been growing at least two different varieties of maize. The similarity between Nassaw and Ayers Town maize indicates continuity in seed stock despite community relocation after the 1759 smallpox epidemic. The smudge pits from Old Town are attributed to the post-Cornwallis habitation (1781-1800). Additional research will be necessary to determine the source of the larger maize varietal being grown at Old Town during this period.

Acknowledgements

Steve Davis and Brett Riggs established the Catawba Project, which has been supported by the UNC-RLA, National Geographic Society, Center for the Study of the American South, and the UNC Graduate School, among others. I would like to thank them for the opportunity to work on this project and access the resulting collections. I am also indebted to Margie Scarry for sharing her practice and insights concerning cob analysis and to the RLA for providing the equipment necessary to complete this work. David Cranford shared mapping and chronological information for Ayers Town and Old Town; I am grateful for his assistance and collaborative spirit. Greg Kopsch provided poster design services and logistical support without which this work could not have been completed.

References

Davis, R. P. Stephen Jr. and Brett H. Riggs (2004) An Introduction to the Catawba Project. *North Carolina Archaeology* 53:1-41. Davis, R. P. Stephen Jr., Brett H. Riggs, and David J. Cranford. (2015) Archaeology At Ayers Town: An Early Federal Period Community in the Catawba Nation. University of North Carolina, Research Laboratories of Archaeology, Research Report No. 37, Chapel Hill. Fitts, Mary Elizabeth (forthcoming, 2017) Fit for War: Sustenance and Order in the Mid-Eighteenth- Century Catawba Nation. Gainesville: University Press of Florida.

- Fitts, Mary Elizabeth, Brett H. Riggs and R. P. Stephen Davis Jr. (2007) Summary Report of 2007 Archaeological Investigations at Catawba Nassaw Town (38Yk434), York County, South Carolina. Chapel Hill: UNC Research Laboratories of Archaeology. King, Frances B. (1994) Variability in Cob and Kernel Characteristics of North American Maize Cultivars. IN *Corn and Culture in the*
- Prehistoric New World. Edited by Sissel Johannessen and Christine A. Hastorf. Pp. 35-54. Boulder: Westview Press. Scarry, C. Margaret. (1994) Variability in Late Prehistoric Corn from the Lower Southeast. IN Corn and Culture in the Prehistoric New World. Edited by Sissel Johannessen and Christine A. Hastorf. Pp. 347-367. Boulder: Westview Press.